School Travel Plan

ST JOHN VIANNEY RC PRIMARY



Table of Contents

Intr	oduction2
Sch	ool Information3
	Pupil Numbers3
	Staff Numbers3
	Clubs and Activities
	Sustainability Initiatives
	School Crossing Patrol4
Han	ds Up Survey4
Trav	vel Survey5
	Parents response to SfP Measures5
	Staff response to SfP Measures6
	Parent Survey on how they currently travel to school with their children6
	Staff Survey on how they currently travel to school6
	Barriers/issues on the routes to school
Acti	ons and Travel Plan Updates7
	Current cycle/scooter parking within school grounds Error! Bookmark not defined.
	Measure7
	Delivery By7
	Timetable of events for the coming session8
	Event8
	Dates to run8
	Monitoring and Evaluation8
	Sign Off9

Introduction

St John Vianney RC Primary School has approximately 241 pupils, including nursery pupils.

This school travel plan is a document that summarises our current travel patterns and traffic problems that exist around the school. It addresses all aspects of the journey to school and encourages walking, cycling and other sustainable travel choices such as using public transport. It also supports better management of the remaining 'school run vehicles'.

It is easy to understand why sustainable travel is important, but much harder to put it into practice. This plan shows how we can encourage more sustainable travel choices and help reduce the problems that arise from using cars unnecessarily on the school run. More specifically, this travel plan contains a package of measures tailored to the needs of St John Vianney RC Primary School.

Through this travel plan we seek to:

- Encourage students, parents and staff to think about travel choices and choose alternatives to the car when coming to school;
- Encourage active travel like walking, scooting and cycling;
- Measure change in travel behaviours, and;
- Develop Safer Routes to School

It is important to ensure that all relevant partners are involved when developing a travel plan so that we can all work together to achieve more active travel and reduce the number of cars at our school gates.

Over the 5 year lifecycle of this plan, the school leadership will continue to work with school staff, the parent council and the Road Safety team at The City of Edinburgh Council.

School Information

Pupil Numbers

Nursery	27
P1	24
P2	28
P3	51
P4	41
P5	18
P6	27
P7	25
Total	241

Staff Numbers

There are currently 37 staff employed at St John Vianney RC Primary School

Clubs and Activities

Current before and after school activities -

•	Breakfast club	Every day	From 8am
•	After school club	Every day	till 5.45pm
•	After school Dance class	Tuesdays	till 4pm
•	After school Mini-kickers	Wednesday	till 4pm
•	After school football	Thursday	till 4.15pm
•	After school Judo	Friday	till 1.20pm

For more information visit <u>St John Vianney RC Primary School, Edinburgh.</u> | <u>Welcome to our wonderful School.</u> (stjohnvianneyedinburgh.com)

Sustainability Initiatives

The Sustainable Travel and Road Safety award (STAR) is based on how much the school has done to promote the aims set out in this plan on an annual basis. St John Vianney RC Primary School currently has no award by working through the measures below will look to gain a rating.

The City of Edinburgh Council has developed the <u>City Mobility Plan to 2030</u> which sets out targets in increasing the number of journeys made using sustainable modes of travel across the city, which works towards reducing the transport related emissions being produced across the city.

School Crossing Patrol

There is one crossing patrol guide for St John Vianney RC Primary School located on:

• Gilmerton Road at the entrance to Walter Scott Avenue

School crossing locations can be located using The City of Edinburgh Council Atlas

Current cycle/scooter parking within school grounds

Current Facilities	Number of Units	Spaces available
Cycle boxes/cages	2	26
Scooter Mushrooms	0	0

Hands Up Survey

Each year the school is asked to participate in a survey which is produced by Sustrans here are the results from the previous 5 years. As part of this travel plan, the school are agreeing to participate in this on an annual basis to enable us to monitor the effectiveness of the measures being implemented to support sustainable travel.

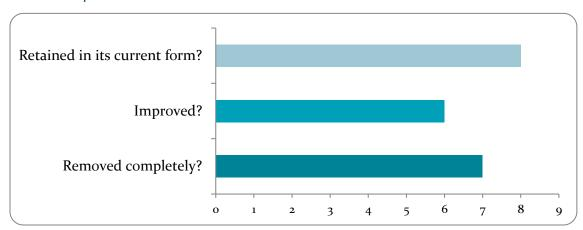
Year	Walk	Cycle	Scooter / Skate	Park & Stride	Driven	Bus	Taxi	Other
2017	-	-	-	-	-	-	-	-
2018	-	-	-	-	-	-	-	-
2019	30.9%	4.8%	2.4%	39.1%	15.9%	4.3%	2.4%	0%
2020	31.8%	3.5%	5.0%	14.4%	41.8%	3.5%	0.0%	0%
2021	27%	3%	1%	16%	46%	7%	1%	0%

Travel Survey

A school travel survey was undertaken from 25th October to 15th November 2021 across the full parent and staff body to establish how people are currently travelling to school and what barriers and issues they face whilst on the journey to school.

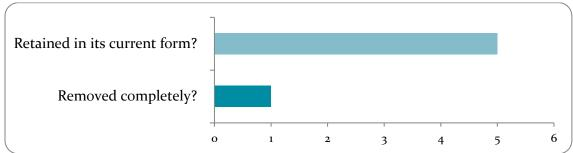
The survey also covered the temporary measures introduced under Spaces for People in response to Covid-19. It asked what they would like to see happen to the measures currently in place going forward. The results of this and the other key questions are as follows:

Parents response to SfP Measures



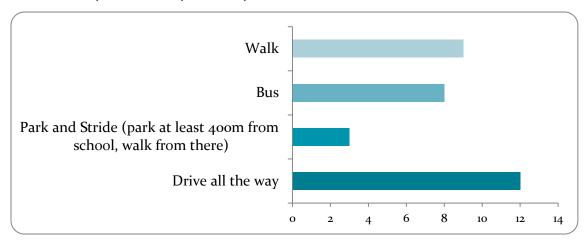
Option	Total	Percent
Retained in its current form?	8	38.10%
Improved?	6	28.57%
Removed completely?	7	33.33%
Not Answered	0	0.00%

Staff response to SfP Measures

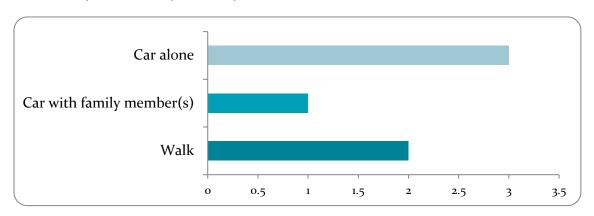


Option	Total	Percent
Retained in its current form?	5	83.33%
Improved?	0	0.00%
Removed completely?	1	16.67%
Not Answered	0	0.00%

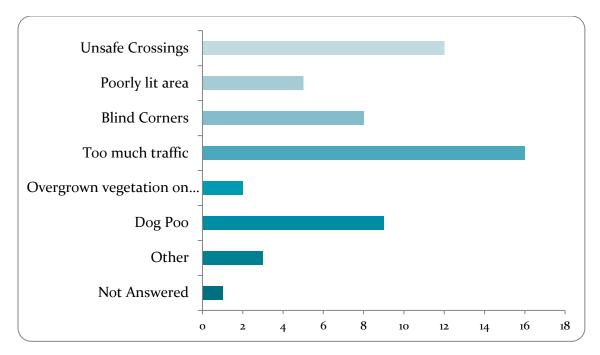
Parent Survey on how they currently travel to school with their children



Staff Survey on how they currently travel to school







Other noted concerns included strangers, nowhere safe to leave bike, no space in breakfast club and parents parking dangerously.

We asked parents what improvements they would like to see introduced and they responded that they would like to see:

- Safe drop off zone around the school
- Safer crossings
- Parking enforcement outside school
- Safe, secure cycle parking available

Actions and Travel Plan Updates

The school has a small percentage of pupils walking to school 28.13%. The school is above the 29% national average with 37.5% of pupils taking the car to school.

<u>Measure</u>	<u>Delivery By</u>	Expected Completion Date	<u>Update</u>
Clean up dog poo	Road Safety to liaise	Summer 2023	
across the catchment	with Street Cleansing		
and run local campaign			
to reduce this			

Cut back vegetation	Road Safety to liaise	Summer 2023	
across the catchment	with Roads Operations		
Parksmart Campaign	Road Safety/JRSO's/	Summer/Autumn	
with parents	School/ Parking/ Police	2023	
School Streets in	Road Safety	2023	Design
immediate vicinity of			Underway
school			
Safe, secure cycle	Road Safety	Summer/Autumn	
parking		2023	
Parking	Road Safety	2023/2024	
Restrictions/Dropped			
Crossings at all			
junctions within 400m			
of the school			
Pedestrian Crossing	Road	2025	
	Safety/School/Parent		
	Council to establish		
	best location		
Ensure JRSO's are	School/Road Safety	Ongoing	
active			
Take part in Sustrans	School	Annually	
Hands Up Survey			
Kerbcraft/Proficency	Road	2023, then as	
Training	Safety/School/Parent	required	
	Council		
Ensure Travel Plan is	School	Annually	
communicated to all			
parents and placed on			
website.			

Timetable of events for the coming session

<u>Event</u>	Dates to run	<u>Complete</u>	Evaluation notes
Parksmart	TBC		
JRSO newsletters	TBC		

Monitoring and Evaluation

• The Road Safety and Active Travel Liaison Officers, School Representatives and the Parent Council meet annually to review plan progress.

- The Road Safety team will undertake ongoing monitoring of campaigns and improvements to note the effectiveness.
- This School Travel Plan will be reviewed in 2027.

Sign Off

Sign On					
This plan has been agreed by the following:					
The City of Edinburgh Council Road Safety	「eam:				
Name: Tracey Bach	Name: Stacey Monteith-Skelton MSc MIHE				
Signature:	Signature:				
Date:	Date:				
St John Vianney RC Primary School:					
Name: Christopher Kelly					
Signature:					
Date:	Date:				
Parent Council:					
Name:					
Signature:					
Date:					